

CITY OF CLOVIS Draft Maps Discussion

Dr. Jeff Tilton, Senior Consultant National Demographics Corporation

January 21, 2025

Districting Process

Step	Description
Pre-draft map hearing November 18	Held prior to release of draft mapsEducation and to solicit input on the composition of districts
Pre-draft map hearing December 16	Held prior to release of draft mapsEducation and to solicit input on the composition of districts
Community Workshop January 9	Clovis Transit Center, 6 p.m.Learn about the process and mapping tools
Release draft maps	Maps must be posted at least 7 days prior to hearingPublic maps must be submitted by 10 days prior to hearing
Hearing on draft maps January 21	 Discuss and revise the draft maps Deadline to submissions: January 9, 5 p.m.
Hearing on draft maps February 10	 Discuss and revise the draft maps Deadline to submissions: January 30, 5 p.m.
Selection of final map March 3	 Select final map and the election sequence; Ordinance first reading Final map must be posted at least 7 days prior to adoption <i>Deadline to submissions: February 21, 5 p.m.</i>
Ordinance adoption March 10	Map adopted via Ordinance
Within 21 days of map adoption	Issue compliance report

Districting Rules and Goals

1. Federal Laws

Equal Population Federal Voting Rights Act No Racial Gerrymandering



2. California Criteria

Mandatory in prioritized order:

- 1. Geographically contiguous
- Avoid division of neighborhoods and "communities of interest" (Socio-economic geographic areas that should be kept together)
- 3. Easily identifiable boundaries

4. Compact

(Do not bypass one group of people to get to a more distant group of people)

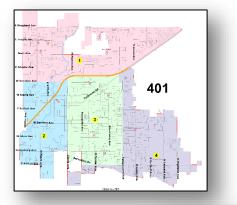
2. California Prohibition

"Shall not adopt election district boundaries for the purpose of favoring or discriminating against an incumbent, political candidate, or political party."

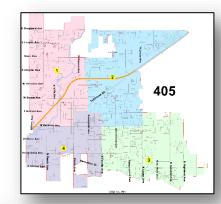
No other criterion may be prioritized over statutory criteria.

3. Other Traditional Redistricting Principles

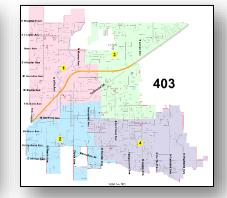
Future population growth

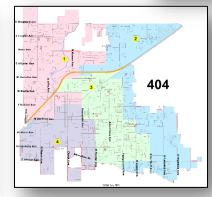


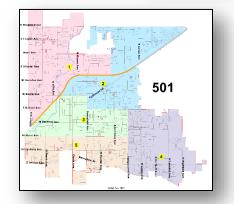
The Maps





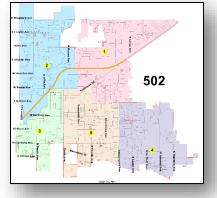


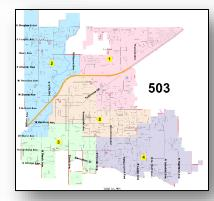


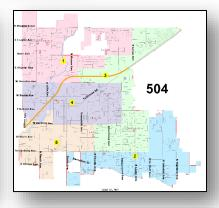


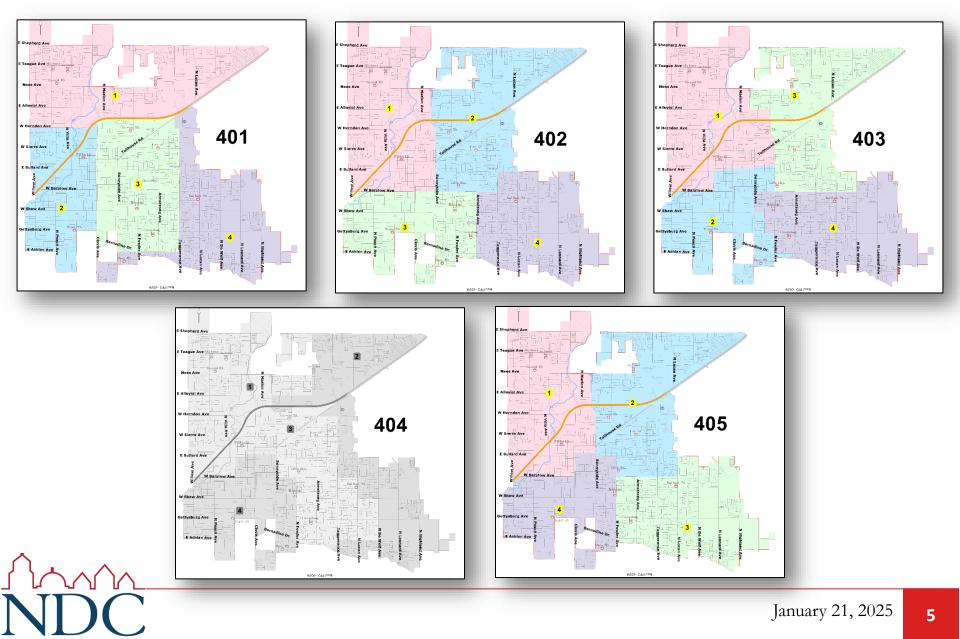
 $\sqrt{}$

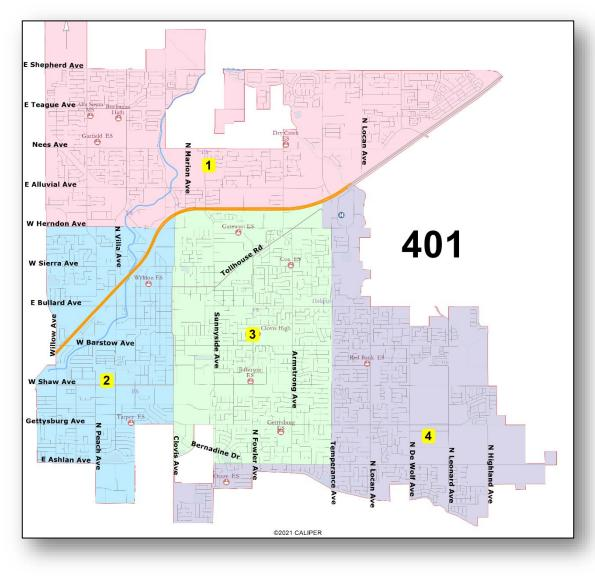
 \mathbf{V}

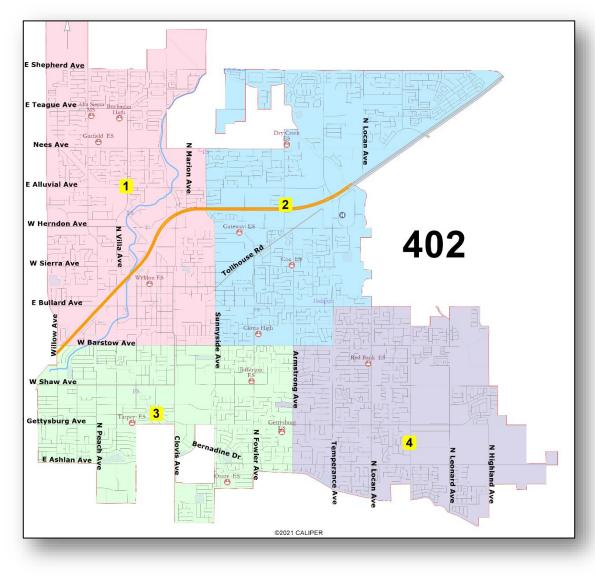


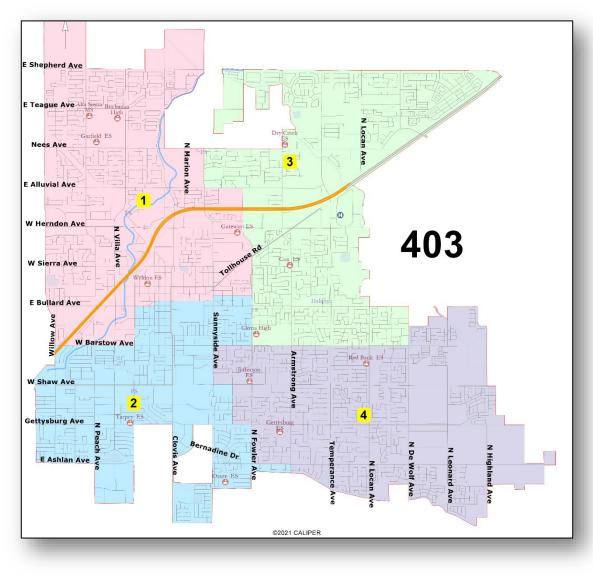


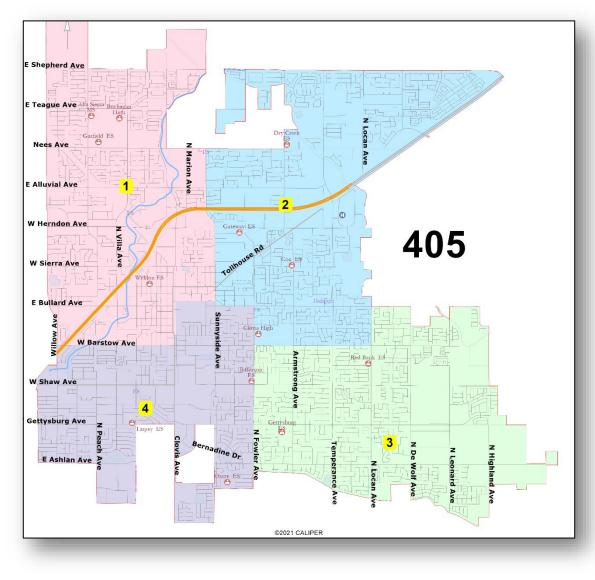


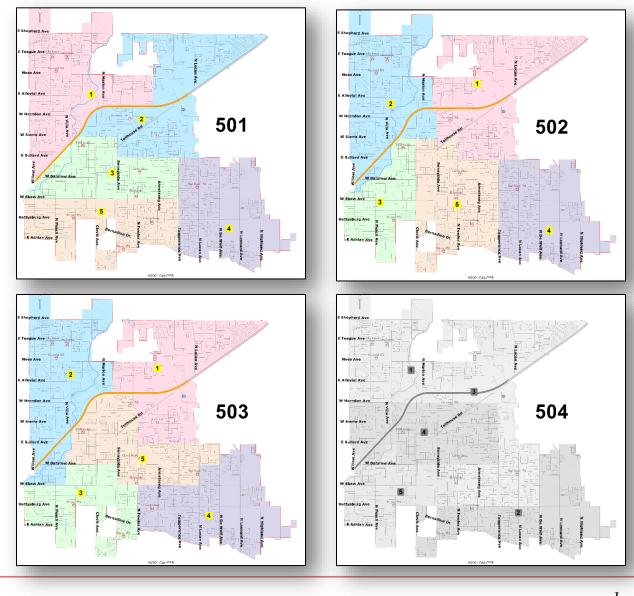






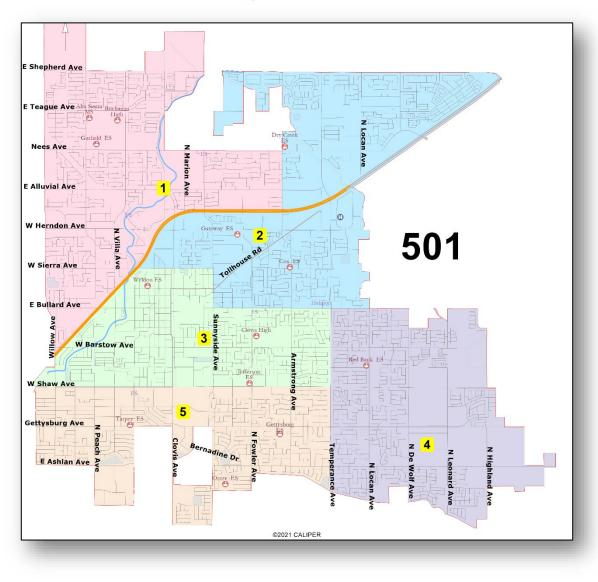


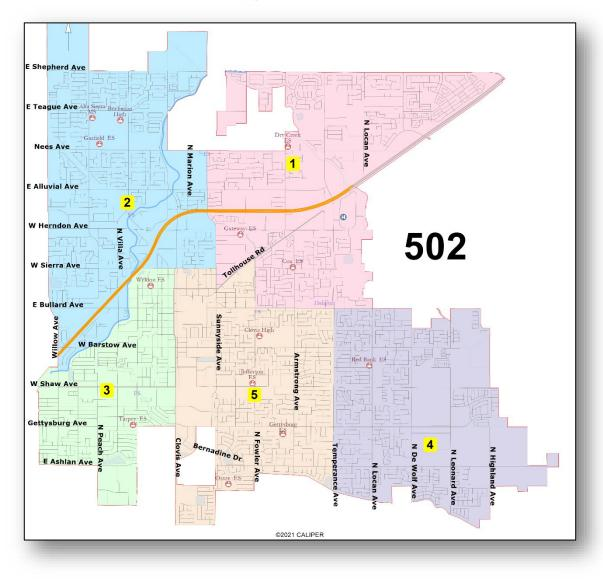




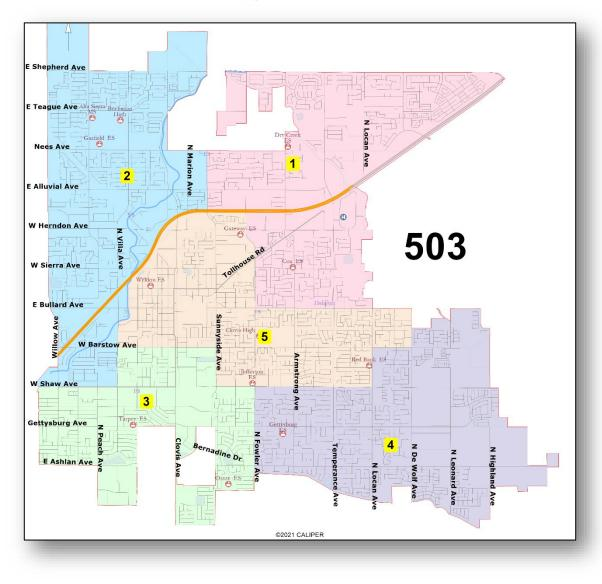
 \sim

January 21, 2025 **10**





January 21, 2025 12



January 21, 2025 **13**

Proposed Election Sequencing

400 Districting, At Large Mayor (First Elected in 2026)

401:

2026 Election: Districts 1 and 2 2028 Election: Districts 3 and 4

402:

2026 Election: Districts 1 and 2 2028 Election: Districts 3 and 4

403:

2026 Election: Districts 1 and 3 2028 Election: Districts 2 and 4

405:

2026 Election: Districts 1 and 2 2028 Election: Districts 3 and 4

500 Districting

501:

2026 Election: Districts 1, 2 and 3 2028 Election: Districts 4 and 5

502:

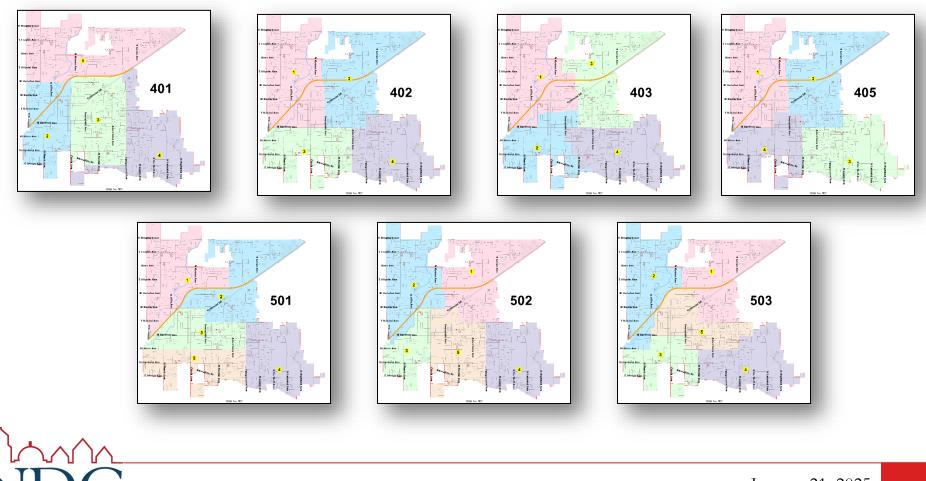
2026 Election: Districts 1, 2 and 3 2028 Election: Districts 4 and 5

503:

2026 Election: Districts 1, 2 and 5 2028 Election: Districts 3 and 4

Discussion / Feedback

What do you like or dislike about the various maps?
What possible changes would improve the maps?



Share Your Thoughts

Website cityofclovis.com

Phone 559.324.2060

Email councildistricts@clovisca.gov

